

Data collection tools for preliminary damage assessment





# 30 days

Request \$

### **FEMA Public Assistance Program**

# **Assistance for Governments and Private Non-Profits**

FEMA Public Assistance (PA) helps state, local, tribal, and territorial governments and certain types of private nonprofit organizations respond to and recover from major disasters or emergencies.

### **FEMA Individual Assistance Program**

**Assistance for Private Individuals and Households** 

FEMA Individual Assistance (IA) provides financial and direct services to eligible individuals and households affected by a disaster, who have uninsured or underinsured necessary expenses and serious needs. While FEMA IA does not cover businesses, we encourage businesses to fill out the survey. This information will be passed along to the Small Business Administration (SBA).



Event

30 days

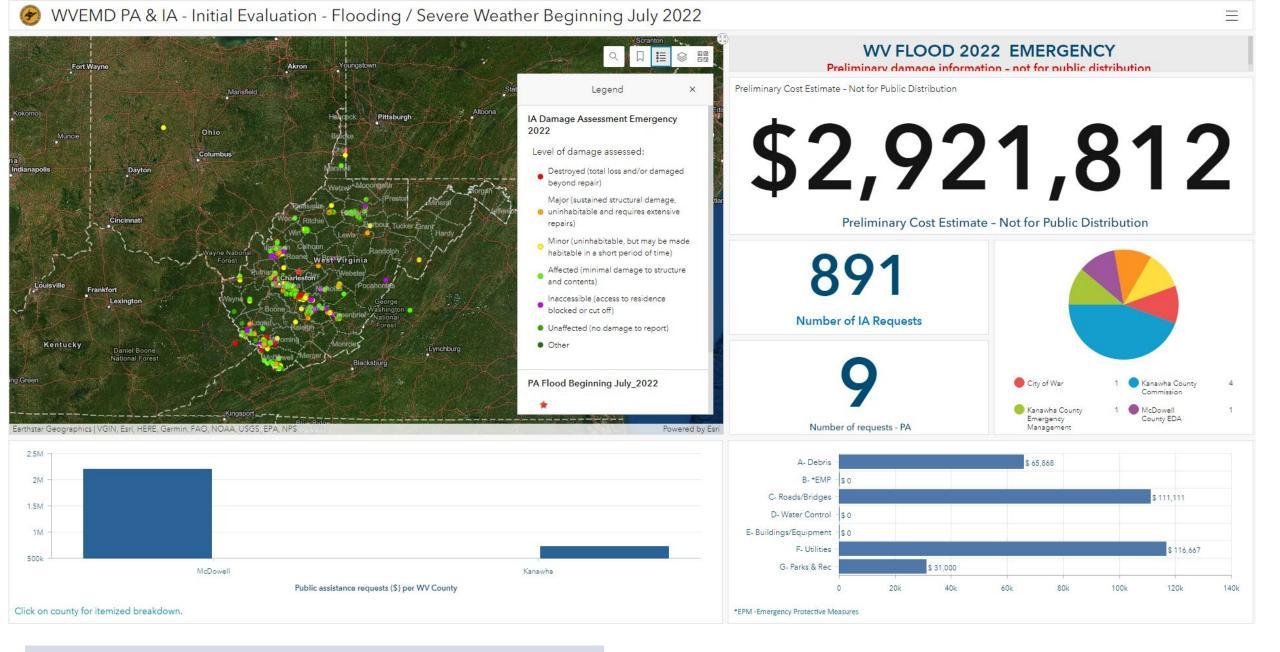
Request Federal \$

5



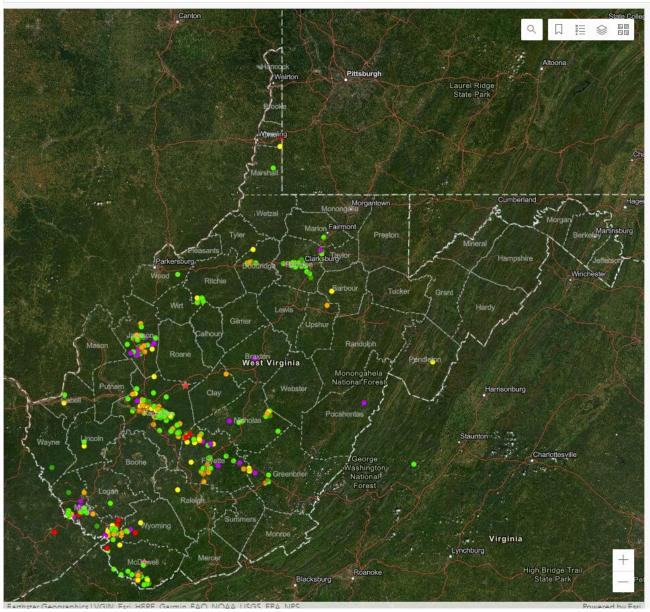


https://wvdhsem.maps.arcgis.com/home/index.html



#### **FEMA Public Assistance Program**





#### IA Damage Assessment Emergency 2022

Level of damage assessed:

- Destroyed (total loss and/or damaged beyond repair)
- Major (sustained structural damage, uninhabitable and requires extensive repairs)
- Minor (uninhabitable, but may be made habitable in a short period of time)
- Affected (minimal damage to structure and contents)
- Inaccessible (access to residence blocked or cut off)
- Unaffected (no damage to
- Other

#### PA Flood Beginning July\_2022



#### WV Counties



#### WV FLOOD 2022 EMERGENCY

#### Beginning July 2022

891

Number of requests - IA

9

Number of requests -

#### Number of surveys and level of damage per county

•			J .		•	
# Surveys	Destroyed	Major	Minor	Affected	Inaccessibili	
1	0	0	0	0		
1	0	0	0	0		
3	0	0	0	0		
12	0	3	0	0		
144	2	23	0	2		
8	0	1	0	0		
42	1	0	0	1		
110	0	12	0	2		
391	3	101	1	11		
1	0	0	0	0		
27	1	6	0	0		
111	5	16	1	4		
	^	2	^			
	1 1 3 12 144 8 42 110 391 1 27	1 0 1 0 3 0 12 0 144 2 8 0 42 1 110 0 391 3 1 0 27 1 111 5	1 0 0 0 1 0 0 1 2 3 9 1 3 10 1 1 0 0 0 1 1 1 1 0 0 0 1 1 1 1	1 0 0 0 0 0 1 0 0 0 0 0 0 0 0 0 0 0 0 0	1     0     0     0     0       1     0     0     0     0       3     0     0     0     0       12     0     3     0     0       144     2     23     0     2       8     0     1     0     0       42     1     0     0     1       110     0     12     0     2       391     3     101     1     11       1     0     0     0     0       27     1     6     0     0       111     5     16     1     4       44     0     0     0     0	

#### **Destroyed or Major Damage**

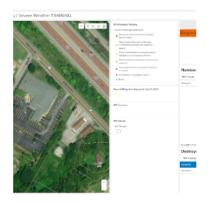
WV County:	Street Address:	City/Town:	State	Zip Code
Barbour	1685 South Indian F	Philippi	WV	26416
Braxton	2197 cutlip fork rd	Gassaway	WV	26624
Cabell	726 Elm Street	Barboursville	WV	25504
abell 6262A Little 7 Mile		Huntington	WV	25702
Cabell	3443 mount union r	Huntington	WV	25701
Doddridge	204 Herbert Avenue	Smithburg	WV	26456
Doddridge	180 Herbert Ave	Smithburg	wv	26436


## **FEMA Individual Assistance Program**



WVEMD IA Preliminar damage informat...

WVEMD IA Tool Kit Data Collection Tools







QR Code



IA Survey 123

Data Collection Tools

#### **FEMA Individual Assistance Program**

#### Assistance for Private Individuals and Households

FEMA Individual Assistance (IA) provides financial and direct services to eligible individuals and households affected by a disaster, who have uninsured or underinsured necessary expenses and serious needs. While FEMA IA does not cover businesses, we encourage businesses to fill out the survey. This information will be passed along to the Small Business Administration (SBA).

When reporting your home address, please use the 911 address

# Survey 123

https://sites.google.com/wv.gov/wvemd-iasurvey-training/home



Nuvia E. Villamizar, B.S, M.S.

GIS Manager
Preparedness Section
WV Emergency Management Division
2403 Fairlawn Avenue, Dunbar, WV 25064
Cell:(304)382-8109

Phone: (304) 558-5380 ext 47676

nuvia.e.villamizar@wv.gov